

PL/18/4593/RC Site Of Chiltern Pools, Drake Hall, Community

Centre, Amersham Library and Associated Car Parks and Part Of

King George V Playing Fields, Amersham HP6 5AH AMERSHAM Builder's Yard Swimming Pool Centre El Sub Sta AMERSHAM King George's Field Police Station

Scale: 1:2,000

This map is reproduced from the Ordnance Survey map with the permission of the Controller of Her Majesty's Stationery Officer ©

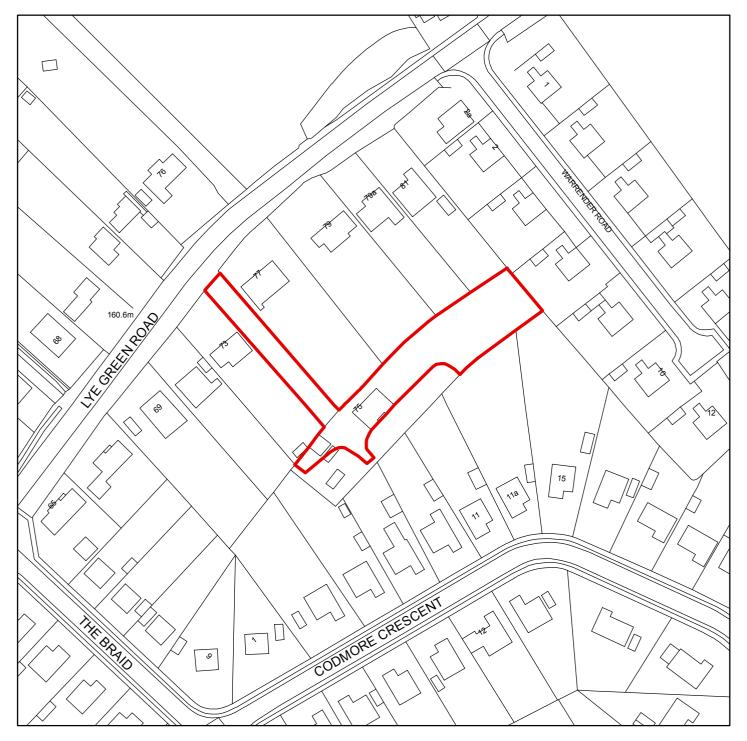
Crown Copyright.

Organisation	Chiltern District Council
Department	Planning & Environment
Comments	
Date	
SLA Number	100033578.2016

PL/18/3887/FA



75 Lye Green Road, Chesham, Buckinghamshire HP5 3NB



Scale: 1:1,250

This map is reproduced from the Ordnance Survey map with the permission of the Controller of Her Majesty's Stationery Officer $\ \ \ \ \ \$

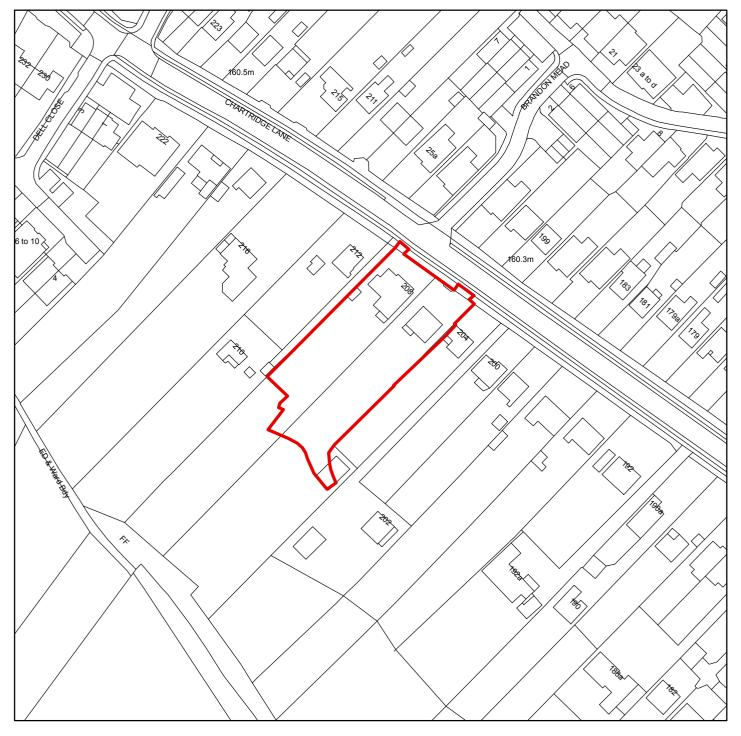
Crown Copyright.

Organisation	Chiltern District Council
Department	Planning & Environment
Comments	
Date	
SLA Number	100033578.2016

PL/18/3904/VRC



Land at 206-208 Chartridge Lane, Chesham, Buckinghamshire



Scale: 1:1,250

This map is reproduced from the Ordnance Survey map with the permission of the Controller of Her Majesty's Stationery Officer $\ \ \ \ \ \$

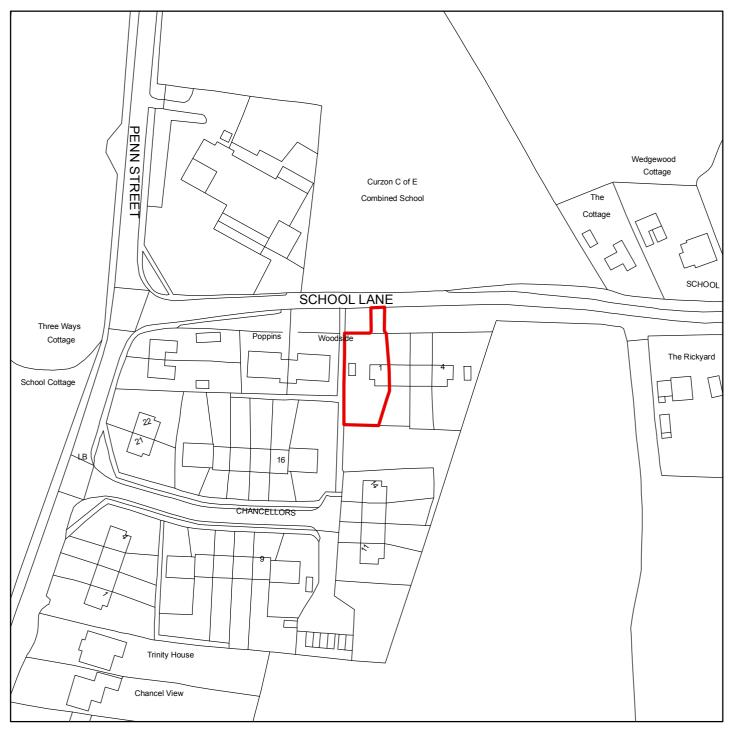
Crown Copyright.

Organisation	Chiltern District Council
Department	Planning & Environment
Comments	
Date	
SLA Number	100033578.2016

PL/18/4307/FA



1 School Lane, Penn Street, Buckinghamshire HP7 0QJ



Scale: 1:1,250

This map is reproduced from the Ordnance Survey map with the permission of the Controller of Her Majesty's Stationery Officer $\ \ \ \ \ \$

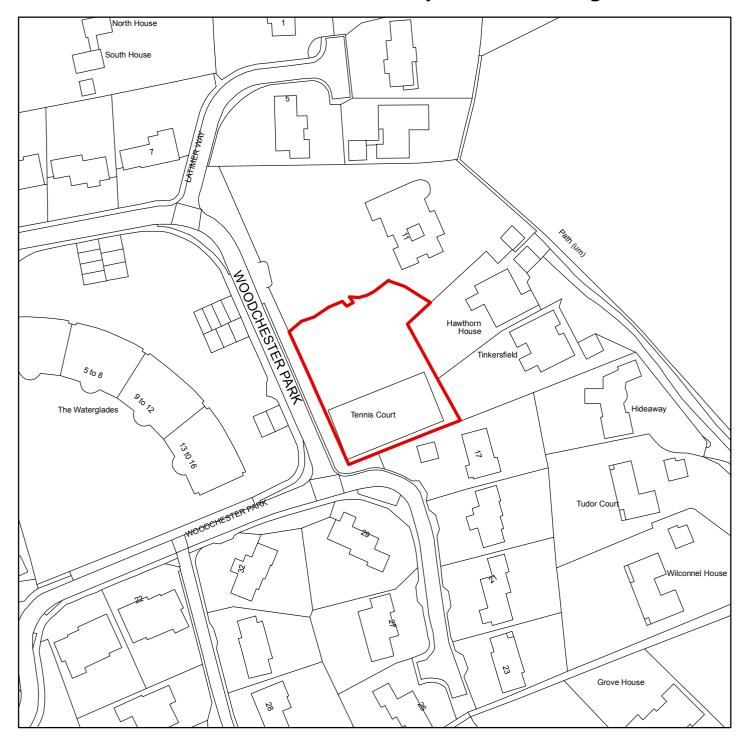
Crown Copyright.

Organisation	Chiltern District Council
Department	Planning & Environment
Comments	
Date	
SLA Number	100033578.2016

PL/18/4331/FA



Woodchester, Woodchester Park, Knotty Green, Buckinghamshire



Scale: 1:1,250

This map is reproduced from the Ordnance Survey map with the permission of the Controller of Her Majesty's Stationery Officer $\ \ \ \ \ \$

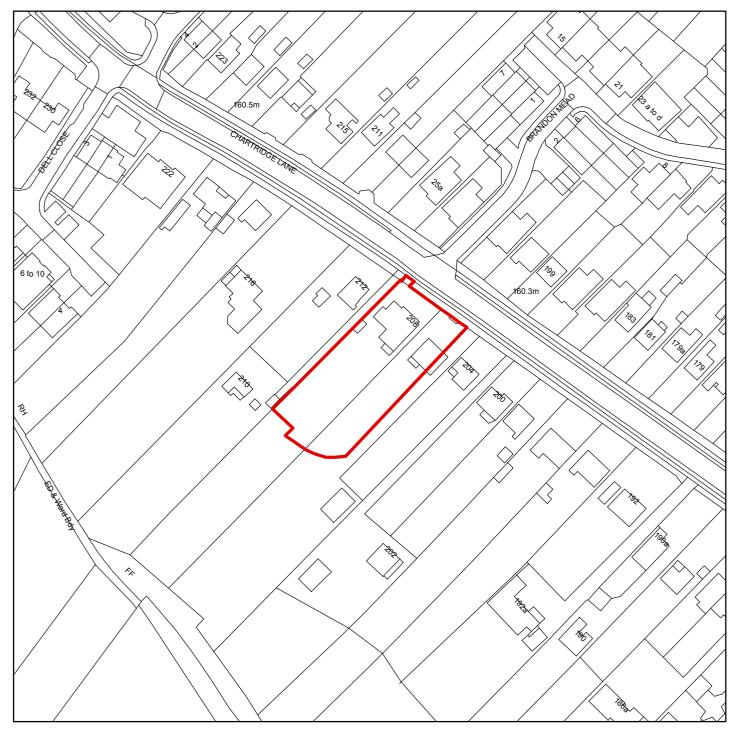
Crown Copyright.

Organisation	Chiltern District Council
Department	Planning & Environment
Comments	
Date	
SLA Number	100033578.2016

PL/18/4372/VRC



Land at 206 - 208 Chartridge Lane, Chesham, Buckinghamshire



Scale: 1:1,250

This map is reproduced from the Ordnance Survey map with the permission of the Controller of Her Majesty's Stationery Officer $\ \ \ \ \ \$

Crown Copyright.

Organisation	Chiltern District Council
Department	Planning & Environment
Comments	
Date	
SLA Number	100033578.2016

PL/18/4461/FA



Little Coppice, Church Road, Penn, Buckinghamshire HP10 8NX



Scale: 1:1,250

This map is reproduced from the Ordnance Survey map with the permission of the Controller of Her Majesty's Stationery Officer $\ \ \ \ \ \$

Crown Copyright.

Organisation	Chiltern District Council
Department	Planning & Environment
Comments	
Date	
SLA Number	100033578.2016

PL/18/4680/FA



Ladymede, Grimms Hill, Great Missenden, Buckinghamshire HP16 9BG



Scale: 1:1,250

This map is reproduced from the Ordnance Survey map with the permission of the Controller of Her Majesty's Stationery Officer $\ \ \ \ \ \$

Crown Copyright.

Organisation	Chiltern District Council
Department	Planning & Environment
Comments	
Date	
SLA Number	100033578.2016